Biozone 1: The Freshwater Pond

This headwaters pond attracts several species of waterfowl in the winter. Pintail ducks, green-winged teal and several species of diving ducks have




A blue-winged teal pair

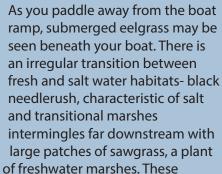
been spotted here. Mottled ducks and wood ducks also use the pond.

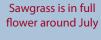
The overlook provides a view of wild rice and sawgrasss along the edges of the pond. This emergent grass-like plant is not a true grass, but rather a sedge and is a common resident of Florida freshwater wetlands. It has triangular stems and sharp sawtooth margins on the leaves.

Biozone 2: Brackish Marsh

Around the launch site you will see a rather abrupt transition between brackish marsh and uplands. Toward the creek an expanse of brackish marsh is dominated by black needlerush with an occasional fringe of smooth cordgrass. Behind you are forested uplands. There is a narrow transition zone between the brackish marsh and the uplands that supports both types of flora. Palm trees and occasional red cedars appear to be growing out of the marsh. Some of the palms are dead, and there are snags of deciduous trees. Here, as in other parts of the Gulf Coast, the gradual rise in sea level is moving the







patches of sawgrass designate higher ground that capture sufficient rainwater to support grasses but not trees or shrubs.

Biozone 3: The Salt Marsh

Barnett Creek gradually broadens as it approaches its confluence with McCormick Creek. Small patches of sawgrass and a woody shrub called high-tide bush occupy higher spots. Narrow ridges support occasional cabbage palms but pines and deciduous trees are scarce as you get close to the Gulf.

The salt marsh is teeming with life even though the animals might be hidden. Marsh grasses capture abundant nutrients flowing into the estuary and provide shelter while the residue of dead grasses provides nourishment for many small animals. Alligators are common, as are freshwater fishes like smallmouth bass; both may venture into brackish waters to feed on abundant small fishes and invertebrates. Raccoons and river otters may forage here as well. Ospreys, bald eagles and wading birds are often seen.

Marshes are nurseries for many immature marine fishes and invertebrates and protect the land from storm surge conditions.

Spotlight: Freshwater Wetlands and Waterfowl

The Fish and Wildlife Service has sometimes tried to conserve migratory waterfowl by building dikes around coastal marshes, protecting them from tides and turning them into freshwater wetlands which ducks and geese prefer. This controversial practice creates habitat for waterfowl but degrades or makes inaccessible habitats for juvenile saltwater fishes. Impoundment of brackish marshes has not been a wildlife management practices of the Lower

Suwannee National Wildlife Refuge.

You can see impounded coastal marshes by visiting St. Mark's or Merritt Island National Wildlife Refuges.



An impoundment at St. Mark's NWR

www.FriendsofRefuges.org

As a membership organization, through voluntary action, Friends supports the Refuges and their work to conserve the region's wildlife and the places they need to thrive. We invite you to enjoy their pristine and primitive beauty with us.

© 2017 Friends LSCKNWR

THE REFUGE FROM THE WATER

BARNETT TO McCORMICK CREEK

Two brackish tidal creeks within the Refuge offer excellent wildlife viewing.

Length and Time:

- One-way 3 1/2 miles; 1.5 2 hours
- Round trip 7 miles; 3 4 hours

Skill Level: Suitable for beginner paddlers because the narrower portions are protected from winds; however, winds in the wide areas can create chop. The creeks are tidal and tides can be strong at times, it is generally easier to paddle around high tide. Basic navigational skills are required and a GPS is recommended.



